

Pedestrian & Bike Crashes

Alcoa: January 2009 - June 2019

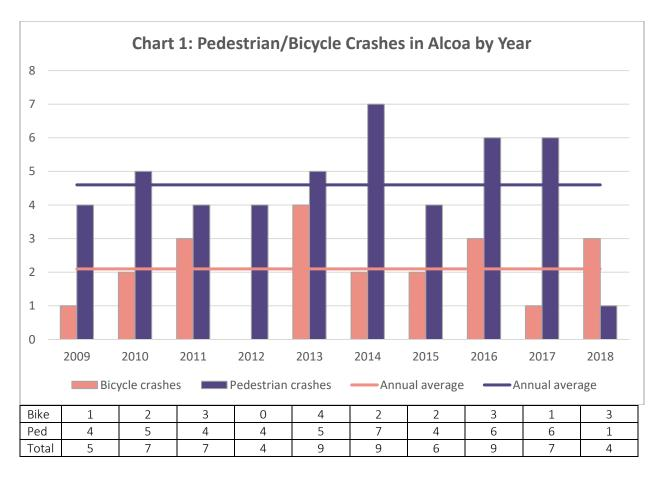


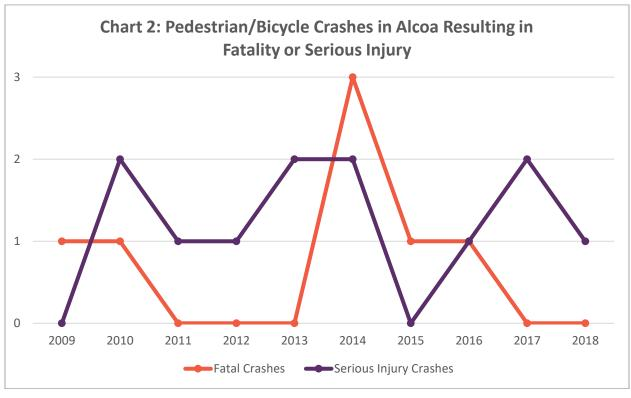
OVERVIEW

- Between January of 2009 and June of 2019, there were 68 crashes involving either pedestrians or bicyclists. This results in a rate of 0.5 crashes per month, 6.5 crashes per year.
- 45 crashes (66 percent) involved pedestrians, while 22 involved bicyclists.
- Almost all of the crashes (67, or 99 percent) involved the injury or death of a person walking or bicycling.
 - o 60 crashes involved injuries only, and another 7 involved a fatality. All 7 fatalities involved people walking.
 - o 13 out of 60 (22 percent) injury-only crashes involved serious injuries.¹
- Chart 1 shows the number of crashes by year. Chart 2 shows the number of fatal and serious injury crashes by year.

-

¹ Crash reports rank the severity of crashes as either fatal, suspected serious injury, suspected minor injury, possible injury, or no injury. Suspected serious injury crashes used to be reported as "incapacitating," and suspected minor injury crashes were reported as "non-incapacitating." For this report, suspected serious and incapacitating crashes are combined as "serious injury" crashes.

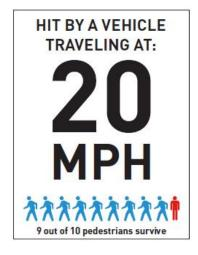


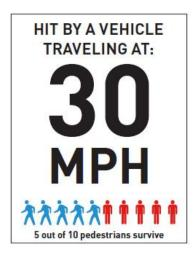


CRASH SEVERITY

Crashes in suburban and rural locations are less common, but tend to be more severe. This is likely due to higher travel speed of motor vehicles, compared with speeds in urban areas. For example, Cumberland Avenue in Knoxville has the most pedestrian/bicycle crashes per mile of any corridor in the Region, yet it hasn't seen any pedestrian/bicycle fatalities since 2007. By contrast, Oak Ridge Highway in Knox County saw only five pedestrian/bicycle crashes over eight years, but three of those crashes resulted in fatalities.

The graphic below illustrates the likelihood of a pedestrian being killed in a crash based on the speed of the motor vehicle.





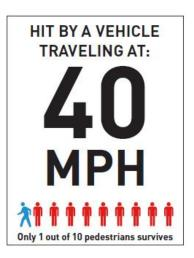
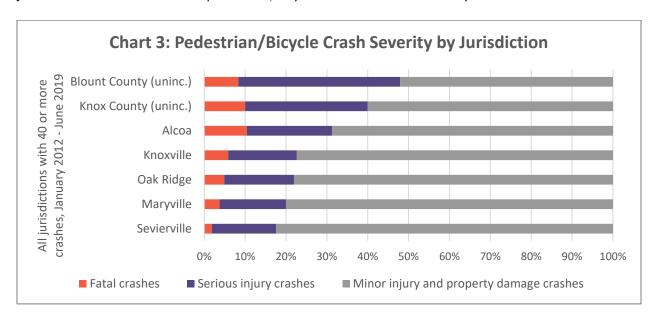


Chart 3 compares the prevalence of fatal and serious injuries in pedestrian/bicycle crashes among all jurisdictions with more than 40 pedestrian/bicycle crashes between January 2012 and June 2019.



The location of 2 crashes (3 percent) in Alcoa is uncertain because of incomplete information in the crash reports. Another crash occurred on an Interstate highway. The remainder of this report focuses on the 65 crashes that occurred on surface streets (non-Interstates) where the location is certain.

MAJOR ARTERIALS

- A disproportionate share of pedestrian/bicycle crashes, especially serious crashes, occurred on major arterials (streets such as Hall Road and U.S. 129 [Alcoa Highway]).
 - o 15 percent of crashes (10 crashes) occurred on major arterials. 5 took place on Hall Road, while 4 occurred on U.S. 129, and 1 on the U.S. 129 Bypass.
 - o 5 of the major arterial crashes involved people walking, while 5 involved bicyclists
 - Crashes on major arterials resulted in 3 serious injuries, which is 23 percent of all serious injuries resulting from pedestrian/bicycle crashes.
 - o There were no fatalities on major arterials.

TYPES OF CRASHES ANALYZED IN THIS REPORT

This report analyzes certain crash factors. It focuses on identifying locations and behaviors where interventions – in the form of design changes, education, or enforcement – may help to prevent future crashes. 32 (49 percent) of the 65 total crashes fit into one of these categories. Categories of crashes analyzed in this report are:

- Drivers failing to yield while turning. These are crashes where the report indicates that the
 pedestrian or bicyclist was behaving properly while traveling along or across a street, and the driver
 failed to yield while making a turn. These crashes suggest the need for changes to the geometry of
 the intersections and/or to the function of the traffic signals to prevent future crashes. Education
 and traffic enforcement can also help prevent these types of crashes.
- People struck by cars while walking in locations without sidewalks. These are crashes where the
 report indicates the pedestrian was walking along a street without sidewalks and was struck by a
 car. These crashes indicate the need for sidewalks to be installed.
- **Drivers failing to yield while going straight.** These are crashes where the report indicates that the pedestrian or cyclist was crossing the street in a legal crosswalk², either marked or unmarked, and was struck by a driver. These crashes indicate the need for better design of crossing locations, which may include reducing crossing distances and the addition of signs, beacons, or signals. Education and traffic enforcement can also help prevent this type of crash.
- Bicyclists riding in locations without safe facilities. This category encompasses two crash factors: crashes where a bicyclist was struck from behind, or was struck while riding on the sidewalk.³ These crashes indicate the need for a safe bicycle facility along a corridor.
- People struck by cars while crossing a street outside of an intersection or marked midblock
 crossing. These are crashes where the report indicates a pedestrian was struck while crossing a
 street at a location other than an intersection or a marked midblock crossing. These crashes suggest
 the need for additional crossings, as the existing crossings may be dangerous or inconvenient.
 Education of pedestrians can also help prevent this type of crash.
- **Bicyclists riding in an unsafe manner or location.** This category encompasses two crash factors: crashes where the bicyclist was either riding on the street against traffic, or riding at night with no lights. These crashes suggest the need for education for bicyclists.

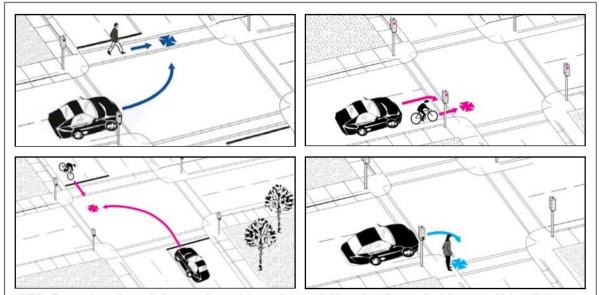
² Tennessee Code Annotated 55-8-101 (11) defines "crosswalk" as "(A) That part of a roadway at an intersection included within the connections of the lateral lines of the sidewalks on opposite sides of the highway measured from the curbs or, in the absence of curbs, from the edges of the traversable roadway; or (B) Any portion of a roadway at an intersection or elsewhere distinctly indicated for pedestrian crossing by lines or other markings on the surface."

³ Riding a bicycle on the sidewalk is legal. Bicycle safety educators generally warn against it, because of the danger from turning motor vehicles.

TABLE 1: Crash Factors		Number of Crashes			Percent of
		Ped	Bike	Total	Crashes*
1. Drivers failing to yield while turning (9 total	Turning left	4	1	5	16
	Turning right (not right on red)	1	1	2	6
	Turning right on red light	1	0	1	3
crashes)	Direction of turn unclear	0	1	1	3
2. Pedestrian struck while walking along corridor without sidewalks		4	n/a	4	13
3. Driver failing to yield while going straight		4	1	5	16
4. Bicyclist riding on sidewalk		n/a	3	3	9
5. Pedestrian crossing street outside of an intersection or marked crosswalk		4	n/a	4	13
6. Bicyclist riding against traffic		n/a	0	0	0
7. Driver striking bicyclist from behind		n/a	5	5	16
8. Bicyclist riding at night with no lights		n/a	2	2	6

^{*}Percentages may not total to 100 due to rounding

Crash Factor 1: Drivers failing to yield while turning



CF1: Examples of crash types where drivers fail to yield and strike pedestrians and bicyclists while turning.

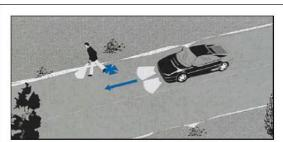
Of the crashes where a crash factor has been identified, 9 (28 percent) involved a pedestrian or bicyclist hit by a car whose driver failed to yield properly when turning.⁴

- Of these, 5 crashes involved drivers turning left; 2 involved a right turn (not on a red light); 1 involved a right turn on red; and in 1 crash the direction of the turn was unclear based on information in the crash report.
- All of these crashes involved injuries, none of them serious injuries or fatalities.
- 6 of these crashes involved pedestrians, and the remaining 3 involved bicyclists.
- 3 areas saw multiple crashes of this type:
 - 3 crashes along Hall Road
 - 2 crashes along Rankin Rd
 - 2 crashes in the New Midland Plaza parking lot
- Table 2 has more details about the locations of these crashes.

⁴ This crash factor is identified only where the bicyclist or pedestrian involved was traveling safely and within the law and the driver failed to yield

TABLE 2: Locations of failure-to-yield crashes (number in red indicates bicyclist involved)					
Corridor	Cross street/area	Left turns	Right turn (not on red)	Right turn on red	Turn direction unclear
Calderwood St	Parking lot of New Midland Plaza	2			
Hall Rd	Fulton St				1
	South of Lindsay St	1			
	Lincoln Rd			1	
Hamilton Crossing Rd	South driveway to Hamilton Crossing Centre		1		
McArthur Rd	N Wright Rd		1		
Rankin Rd	Joule St	1			
	W Lincoln Rd	1			

Crash Factor 2: People struck by cars while walking in locations without sidewalks



CF2: A frequent crash type in rural & suburban areas is pedestrians being struck while walking in locations lacking sidewalks.

In 4 crashes (13 percent), a person walking along a street without a sidewalk was hit by a driver.⁵ All 4 crashes involved injuries, 1 serious, and no fatalities.

Table 3 shows the locations of all crashes of this type.

TABLE 3: Locations of people being struck while walking along streets without sidewalks		
Crash occurred on this street In this area		
E Lincoln Rd	West of N Fifth St	
Hunters Crossing Dr	East of MIddlesettlements Rd	
McArthur Rd	At Pritchard Ct	
U.S. 129	Near Hunt Rd interchange	

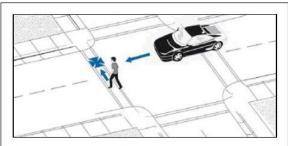
⁵ This crash factor is identified only where the crash report finds that the pedestrian was walking along the side of the road when the crash happened, not cases where pedestrians entered the road to cross.

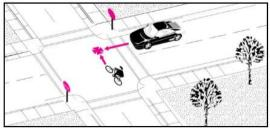
Crash Factor 3: Driver failing to yield while going straight

In 5 crashes, drivers were going straight and failed to yield for a person walking or bicycling across the street in a legal crosswalk, either marked or unmarked, or who otherwise had the right of way.⁶

4 of these crashes involved pedestrians. All of the crashes involved injuries, with 1 fatality (on Calderwood).

Table 4 shows the locations of all crashes of this type.





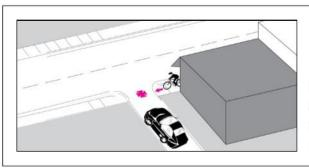
CF3: Examples of crash types where drivers fail to yield while going straight and strike a pedestrian or bicyclist.

TABLE 4: Areas with pedestrians struck by drivers going straight and failing to yield		
Crash occurred on this street In this area		
Faraday St	at Maury St	
N Calderwood St	in New Midland Plaza parking lot	
N Wright Rd	at Birch St/Vose Rd	
S Calderwood St at Sanderson St		
S Hall Rd	in Kroger parking lot	

9

⁶ This crash factor is not identified where the crash report finds that the person walking or bicycling entered the street in a way that failed to give the driver sufficient time to yield the right of way.

Crash Factor 4: Bicyclist riding on sidewalk

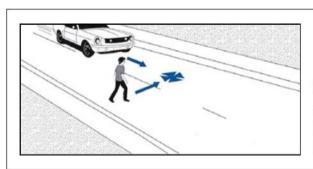


CF4: It's legal for bicyclists to ride on sidewalks. But it can put them in danger of being struck by a driver who does not expect to see them in that location.

3 crashes (9 percent) were associated with bicyclists riding on the sidewalk. All three crashes involved injuries, with no fatalities. **Table 5** shows the locations of all crashes of this type.

TABLE 5: Locations of bicyclists being struck while riding on sidewalks		
Crash occurred on this street In this area		
Gill St	East of S Calderwood St	
N Hall Rd	Joule St	
Springbrook Rd	at E Edison St	

Crash Factor 5: Pedestrian crossing street outside of an intersection or marked crosswalk

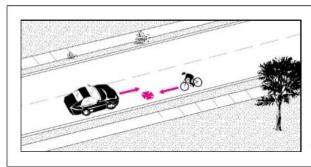


CF5: People crossing streets outside of designated crossing areas can be an indication that more and/or better crossing locations are needed.

In 4 crashes (13 percent), pedestrians were crossing the street outside of an intersection or marked crosswalk. All of these crashes involved injuries, 2 of them serious injuries, with 1 fatality (on W Bessemer St). Table 6 shows the locations of all crashes of this type.

TABLE 6: Areas with pedestrians struck while crossing outside of an intersection or marked crosswalk		
Crash occurred on this street	In this area	
E Hunt Rd	West of Springbrook Rd	
U.S. 129	North of Buick Dr	
U.S. 129 Bypass South of Louisville Rd		
W Bessemer St	West of Hamilton Crossing Dr	

Crash Factor 6: Bicyclist riding against traffic

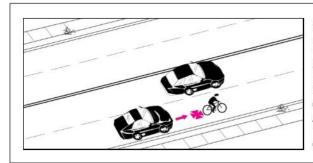


CF6: Some bicyclists ride against traffic in the mistaken belief that it's safer than riding in the same direction as other traffic.

No crashes of this type were reported in Oak Ridge during the time analyzed in this report.

Crash Factor 7: Driver striking bicyclist from behind

5 bicyclists were struck from behind by drivers (16 percent of crashes). All of these crashes involved injuries, 2 of them serious. Two crashes occurred along Hunt Rd. **Table 7** shows the



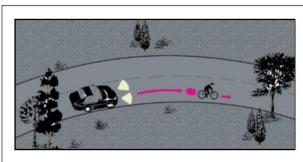
CF7: Drivers striking bicyclists from behind is a relatively uncommon but very dangerous crash type, accounting for 25% of fatal bicycle crashes across the U.S.

locations of all crashes of this type.

TABLE 7: Locations with bicyclists being struck from behind by drivers		
Crash occurred on this street In this area		
E Edison St	East of Springbrook Rd	
E Hunt Rd	Near Troy Ave	
Frary St	Near Mills St	
W Hunt Rd	West of Clingman View Dr	
Wrights Ferry Rd	South of Mentor Rd	

Crash Factor 8: Bicyclist riding at night with no lights

2 bicyclists were struck while riding at night with no lights. Both were injury crashes, 1 serious.



CF8: Tennessee law requires bicyclists riding after dark to use a mounted headlight and rear reflectors. A rear red light is also recommended.

Methodology

Crash data were downloaded from the TITAN database maintained by the State of Tennessee. Crashes were mapped in ArcMap GIS software based on latitude/longitude or closest intersection, where lat/long data were not available. TPO staff then reviewed the location of each crash to correct data errors. TPO staff assigned crash factors based on information obtained from individual crash reports, including crash narratives and information about citations issued.

Image credit

All crash type images are from the Pedestrian and Bicycle Crash Analysis Tool (PBCAT), which was developed by the Federal Highway Administration (FHWA), in cooperation with the National Highway Traffic Safety Administration (NHTSA). The purpose of the PBCAT is to assist with analysis of pedestrian/bicycle crashes with the goal of preventing them.